

Compton Community College District 2022 Redistricting Community Outreach





# Welcome



#### Agenda

Things we will cover:

- Redistricting Basics
- Traditional Redistricting Principles
- Communities of Interest
- Public Testimony on Communities of Interest
- Public Hearing Schedule



## What is Redistricting

Definition

Redistricting is the process of adjusting district lines every 10 years after the release of the U.S. Census. The well-known examples are Congressional and State Legislative Districts, but local governments also must do redistricting.

- The Compton Community College District also must go through this process to ensure the districts are rebalanced after the decennial census.
- Beyond creating districts of equal population, redistricting also serves to empower local communities and preserve voting rights.



## **Traditional Redistricting Principles**

Preventing a District from Becoming a Gerrymander

There are a number of criteria that have been used nationally and upheld by courts.

- Relatively equal size people, not citizens
- Contiguous districts should not hop/jump
- Maintain "communities of interest"
- Follow city/county/local government lines
- Keep districts compact appearance/function



## **Traditional Redistricting Principles**

**Drawing New Districts for Fair Representation** 

There are a number of criteria that have been used nationally and upheld by courts.

- Relatively equal size people, not citizens
- Contiguous districts should not hop/jump
- Maintain "communities of interest"
- Follow city/county/local government lines
- Keep districts compact appearance/function

Bringing like people together for representation

<u>Communities of interest</u> are the building blocks of districts. A community of interest includes ethnic and language minorities and other groups.

- Subjective
- Open-ended to be as inclusive as possible

Communities covered by the Voting Rights Act

- Latinos
- Asians
- African Americans

Bringing like people together for representation

<u>Communities of interest</u> are the building blocks of districts. A community of interest includes ethnic and language minorities and other groups.

- Subjective
- Open-ended to be as inclusive as possible

Communities covered by the Voting Rights Act

- Latinos
- Asians
- African Americans

While communities of interest may include race, it cannot be the *predominant factor* in drawing district boundaries.

Bringing like people together for representation

- Historical communities
- Economic interests
- Racial composition
- Ethnic Areas
- Cultural amenities
- Religious facilities
- Immigrant communities
- Languages spoken
- Geographic features
- Neighborhoods
- Economic opportunity zones

- Tourism Areas
- School districts
- Outdoor recreation areas
- Communities defined by natural resource features
- Downtown / Urban
- Rural or Agricultural
- Homeowner or Renters
- Creative arts communities
- Media markets
- Many, many more

#### What is NOT a Community of Interest

Preventing a Districting from Becoming a Gerrymander

The Fair Maps Act explicitly prohibits these groups from being considered as communities of interest

- Political party affiliation
- Incumbents
- Political candidates

Although the Fair Maps Act only applies to cities and counties, these rules are viewed as best practices for special districts.



Three Critical Questions in Defining YOUR Community

- Does the community have a shared culture, characteristics or bond?
- Is the community geographic in nature? Is the community able to be mapped?
- How would you describe the community's relationship with the jurisdiction, and how is your community affected by the policy decisions made by the elected officials?

## **Community of Interest Forms**

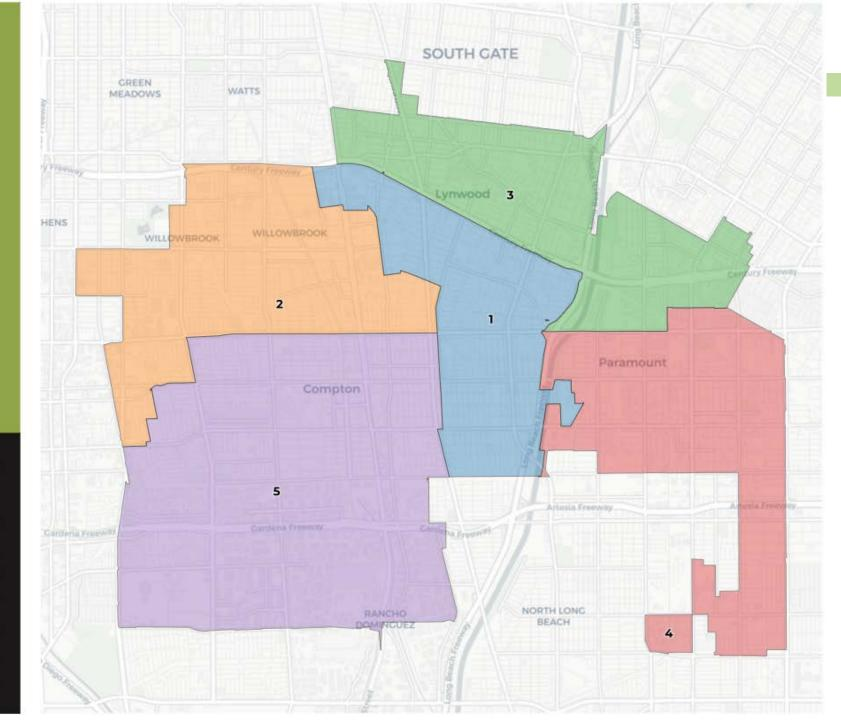
Submitting Your COI Form

- Input can be provided in public hearings or using our Community of Interest Worksheet.
- This can be provided on the website as a part of overall community engagement strategy.
- Some agencies convert these to a webform or survey instrument.



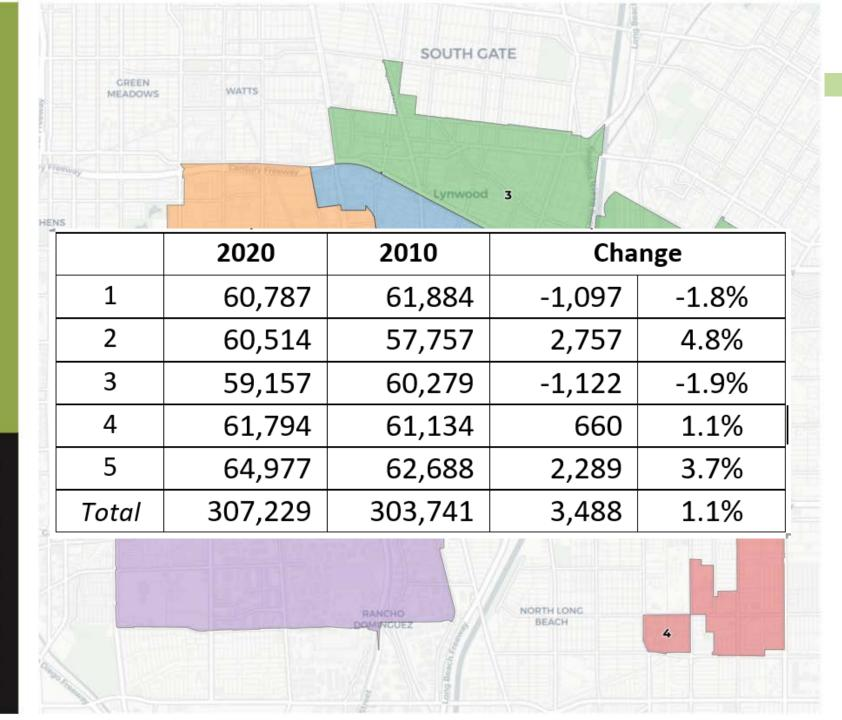


Compton CCD Current Lines





Compton CCD Current Lines





#### 2020 Census

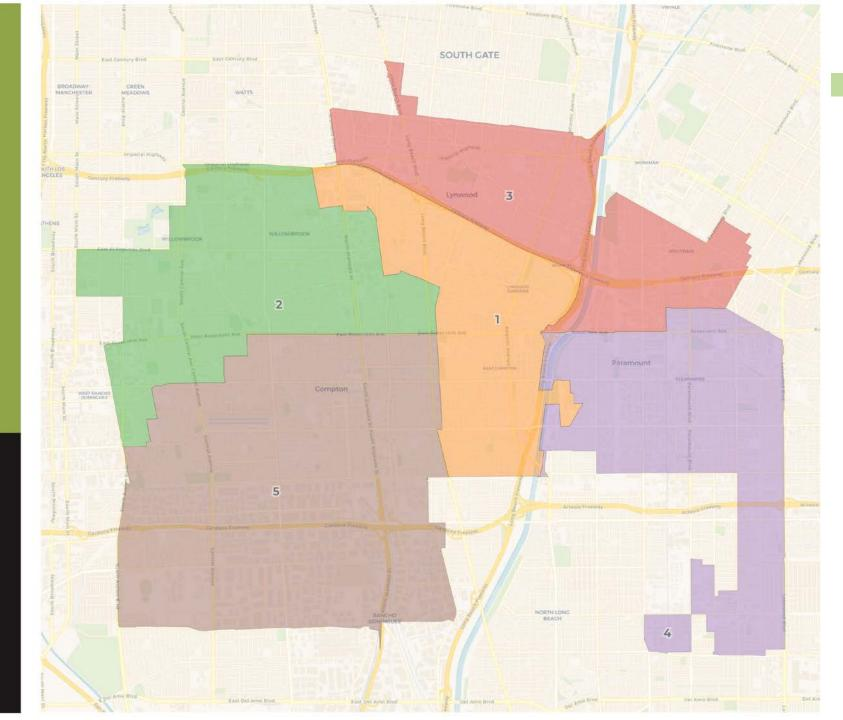
	1	2	3	4	5
Population	60,787	60,514	59,157	61,794	64,977
Deviation	-659	-932	-2,289	348	3,531
Deviation %	-1.1%	-1.5%	-3.7%	0.6%	5.7%
Other	1,963	2,010	2,403	5,987	3,165
Other %	3.2%	3.3%	4.1%	9.7%	4.9%
Latino	50,480	The total deviation of t	ha nlan is tha	sum of 397	40,258
Latino %	83.0%	The total deviation of t the absolute values of		Sum Of .2%	62.0%
Asian					1,211
Asian %	0.4%	districts. Here the plan	n deviation is <b>9</b>	.0%	1.9%
Black	8,073	16,485	3,559	8,689	20,343
Black %	13.3%	27.2%	6.0%	14.1%	31.3%

#### **Citizen Voting Age Population (CVAP)**

1   2   3     Total CVAP   29,712   31,638   30,652     Other CVAP   1,371   915   2,053     Other CVAP %   4.6%   2.9%   6.7%     Latino CVAP   20,798   17,274   24,964     Latino CVAP %   70.0%   54.6%   81.4%     Asian CVAP   293   198   473     Black CVAP   7,251   13,251   3,162	-		
Other CVAP     1,371     915     2,053       Other CVAP %     4.6%     2.9%     6.7%       Latino CVAP     20,798     17,274     24,964       Latino CVAP %     70.0%     54.6%     81.4%       Asian CVAP     293     198     473		4	5
Other CVAP % 4.6% 2.9% 6.7%   Latino CVAP 20,798 17,274 24,964   Latino CVAP % 70.0% 54.6% 81.4%   Asian CVAP 293 198 473   Asian CVAP % 1.0% 0.6% 1.5%	CVAP	33,101	37,073
Latino CVAP 20,798 17,274 24,964   Latino CVAP % 70.0% 54.6% 81.4%   Asian CVAP 293 198 473   Asian CVAP % 1.0% 0.6% 1.5%	r CVAP	4,388	1,936
Latino CVAP %     70.0%     54.6%     81.4%       Asian CVAP     293     198     473       Asian CVAP %     1.0%     0.6%     1.5%	r CVAP %	13.3%	5.2%
Asian CVAP     293     198     473       Asian CVAP %     1.0%     0.6%     1.5%	o CVAP	20,080	16,209
Asian CVAP % 1.0% 0.6% 1.5%	o CVAP %	60.7%	43.7%
	1 CVAP	2,530	726
Black CVAP 7,251 13,251 3,162	1 CVAP %	7.6%	2.0%
	K CVAP	6,103	18,203
Black CVAP % 24.4% 41.9% 10.3%	K CVAP %	18.4%	49.1%

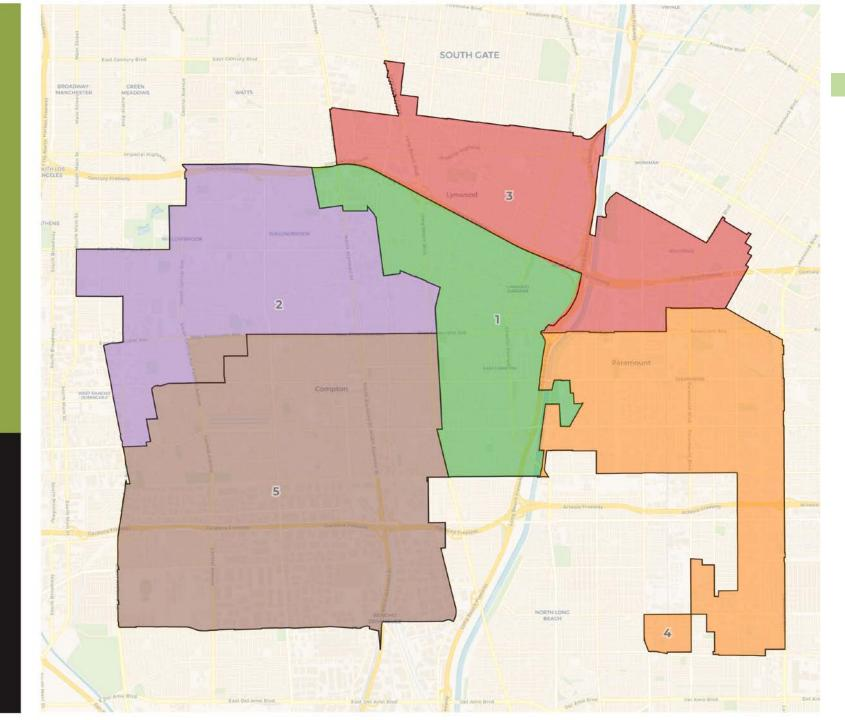


Compton CCD Draft Plan A





Compton CCD Draft A - Current Lines Overlay





#### 2020 Census

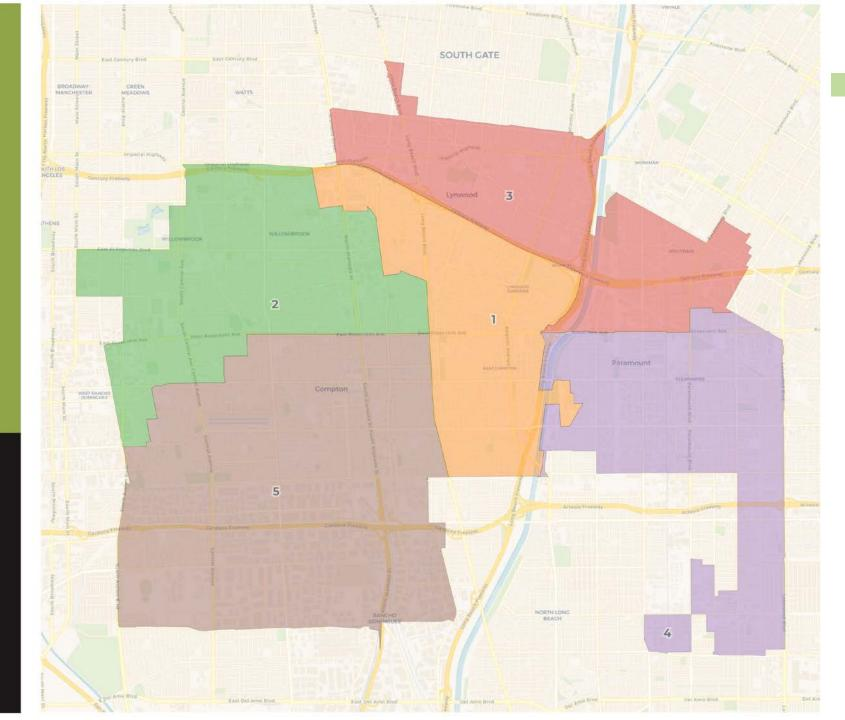
	1	2	3	4	5
Population	60,787	62,813	59,157	61,794	62,678
Deviation	-659	1,367	-2,289	348	1,232
Deviation %	-1.1%	2.2%	-3.7%	0.6%	2.0%
Other	1,963	2,077	2,403	5,987	3,098
Other %	3.2%	3.3%	4.1%	9.7%	4.9%
Latino	50,480	42,946	52,520	43,397	39,020
Latino %	83.0%	68.4%	88.8%	70.2%	62.3%
Asian	271	316	675	3,721	1,206
Asian %	0.4%	0.5%	1.1%	6.0%	1.9%
Black	8,073	17,474	3,559	8,689	19,354
Black %	13.3%	27.8%	6.0%	14.1%	30.9%

#### **Citizen Voting Age Population (CVAP)**

	1	2	3	4	5
Total CVAP	31,052	33,333	31,746	33,887	35,908
Other CVAP	1,584	1,427	1,961	4,156	1,911
Other CVAP %	5.1%	4.3%	6.2%	12.3%	5.3%
Latino CVAP	21,436	18,008	26,080	21,182	15,970
Latino CVAP %	69.0%	54.0%	82.2%	62.5%	44.5%
Asian CVAP	245	200	481	2,530	848
Asian CVAP %	0.8%	0.6%	1.5%	7.5%	2.4%
Black CVAP	7,787	13,698	3,224	6,019	17,179
Black CVAP %	25.1%	41.1%	10.2%	17.8%	47.8%

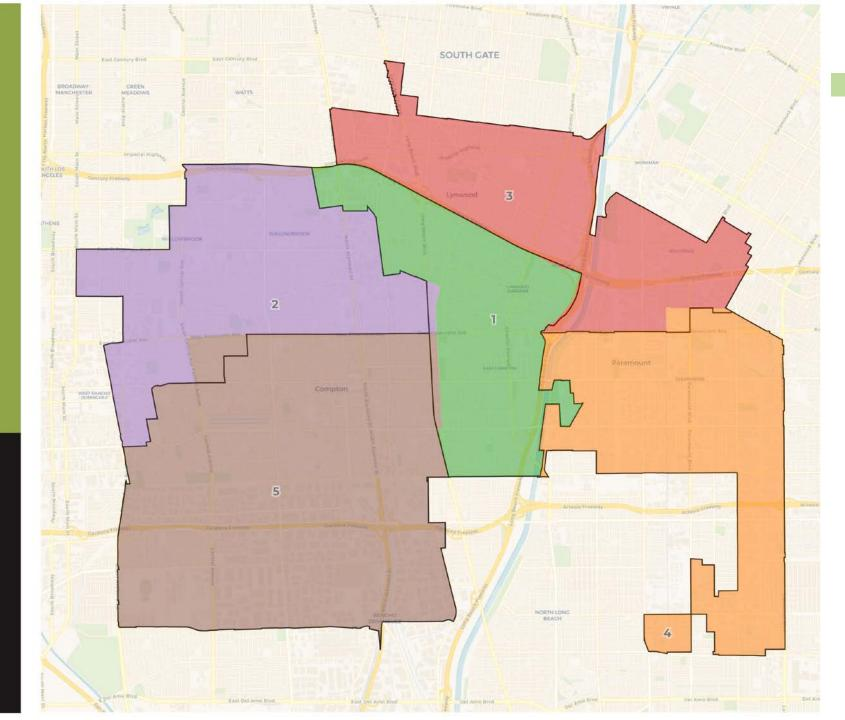


Compton CCD Draft Plan B





Compton CCD Draft B - Current Lines Overlay





#### 2020 Census

	1	2	3	4	5
Population	61,532	62,523	60,471	60,480	62,223
Deviation	86	1,077	-975	-966	777
Deviation %	O.1%	1.8%	-1.6%	-1.6%	1.3%
Other	2,008	2,072	2,474	5,916	3,058
Other %	3.3%	3.3%	4.1%	9.8%	4.9%
Latino	51,051	42,683	53,597	42,320	38,712
Latino %	83.0%	68.3%	88.6%	70.0%	62.2%
Asian	274	316	705	3,691	1,203
Asian %	0.4%	0.5%	1.2%	6.1%	1.9%
Black	8,199	17,452	3,695	8,553	19,250
Black %	13.3%	27.9%	6.1%	14.1%	30.9%

#### **Citizen Voting Age Population (CVAP)**

	1	2	3	4	5
Total CVAP	31,435	33,211	32,444	33,189	35,647
Other CVAP	1,597	1,433	2,065	4,052	1,892
Other CVAP %	5.1%	4.3%	6.4%	12.2%	5.3%
Latino CVAP	21,665	17,893	26,555	20,707	15,856
Latino CVAP %	68.9%	53.9%	81.8%	62.4%	44.5%
Asian CVAP	247	200	497	2,514	846
Asian CVAP %	0.8%	0.6%	1.5%	7.6%	2.4%
Black CVAP	7,926	13,685	3,327	5,916	17,053
Black CVAP %	25.2%	41.2%	10.3%	17.8%	47.8%



#### **Compton CCD Redistricting Process**

**Timeline for Upcoming Meetings** 

January, 2022	Public Hearing on draft maps Third Committee Meeting (if needed) Board of Trustees receives proposed map
February, 2022	Board of Trustees adopts revised Trustee Areas
February 28 <sup>th</sup> , 2022	Draft maps to LACOE

# REDISTRICTING PARTNERS